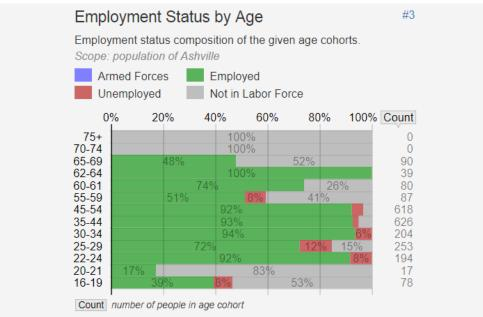


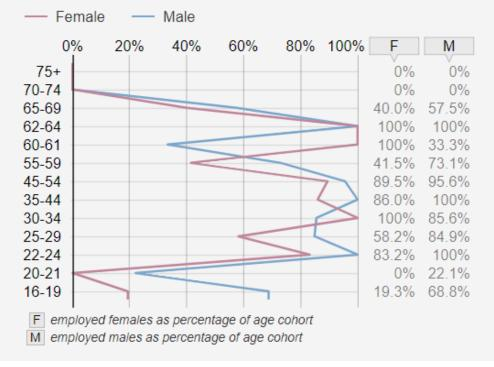
## **Exhibit 1 Continued**

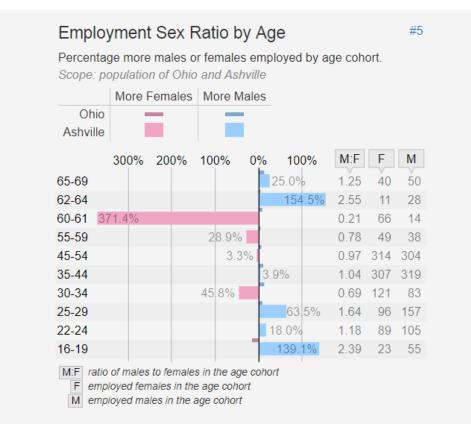


# Employment by Sex and Age

#4

### Percentage of population employed by sex and age cohort. Scope: population of Ashville



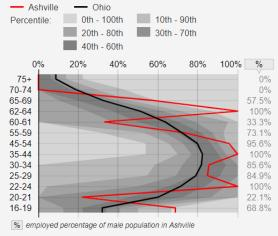


#6

#### Male Employment by Age

Percentage of male population employed by age cohort. Gray areas represent percentile bands from the places in Ohio.

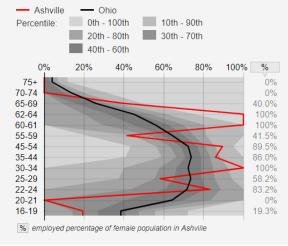
Scope: population of Ohio, Ashville, and selected other places in Ohios



#### Female Employment by Age

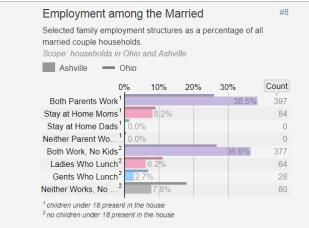
#### #7

Percentage of female population employed by age cohort. Gray areas represent percentile bands from the places in Ohio. Scope: population of Ohio, Ashville, and selected other places in Ohios



### **Exhibit 1 Continued**

#10



#### Employment among the Married With Children #9

Selected employment arrangements as a percentage of married couples with children under 18 present in the house.

Scope: households in Ohio and Ashville Ashville Ohio

Astronie — C						
0	%	20%	40%	60%	80%	Count
Both Work				8	2.5%	397
Stay at Home Moms		17.5%				84
Stay at Home Dads	0.0%	5				0
Neither Work	0.0%	5				0

#### Employment among the Married Without Children

Selected employment arrangements as a percentage of married couples without children under 18 present in the house. Scope: households in Ohio and Ashville

Ashville — Ohio

	-			
0%	20%	40%	60%	Count
			68.7%	377
	11.7%			64
5	.1%			28
	14.6%			80
		11.7% 5.1%	11.7% 5.1%	68.7%

#11 Employment by Educational Attainment

Percentage of population that is employed by highest level of educational attainment among the population aged 25 to 64 years old.

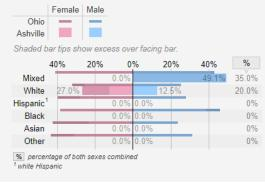
Scope: population of Ohio and Ashville Ashville — Ohio 0% 20% 40% 60% 80% Bachelor's Degree<sup>1</sup> 91.4%

	College <sup>2</sup>			84.0%	539
	iploma <sup>3</sup>			90.8%	817
No H.S. D	iploma <sup>3</sup>		43.9%		72
year	s old	le with given educe			4
<sup>1</sup> or higher	<sup>2</sup> two or f	our year institution	<sup>3</sup> H.S. = Hi	gh School	

#### The Non-Working by Race

#12

Percentage of each ethno-racial group's population 16 to 64 years of age that is either unemployed or not in the labor force. Scope: population of Ohio and Ashville



#### Unemployment by Race

Percentage unemployed of each ethno-racial group's population 16 to 64 years of age.

Scope: population of Ohio and Ashville

Count

479

	Female	Male
Ohio	—	-
Ashville		

Shaded bar tips show excess over facing bar.

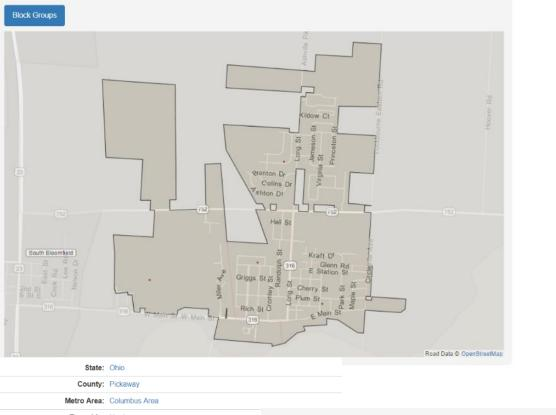
10	0% 0	% 10%	20%	30%	40%	%
Mixed	0.0%				49.1%	35.0%
White	6.0%	3.4%				4.74%
Hispanic <sup>1</sup>	0.0%	0.0%				0%
Black	0.0%	0.0%				0%
Asian	0.0%	0.0%				0%
Other	0.0%	0.0%				0%
% percent		th sexes com	bined			

#13

## **Exhibit 1 Continued**

Scope: po	the armed forces. opulation of Ohio and Ashville	
	Female Male	
Ohio		
Ashville		
Shaded b	ar tips show excess over facing bar.	
0	.1% 0.0% 0.1% 0.2% 0.3% 0.4% 0.5%	0.6% %
White	0.00% 0.00%	0%
Hispanic <sup>1</sup>	0.00% 0.00%	0%
Black	0.00% 0.00%	0%
	0.00% 0.00%	0%
Asian		0%
Asian Mixed	0.00% 0.00%	070

years o		of Ohio an	d Ash	ville			
	Female	Male					
Ohio Ashville							
haded b	haded bar tips show excess over facing bar.						
40	0%	50%	0	%	50%	100%	%
10	0 76	50 /0	. v		30,70	1007	0 /0
10 Other	100.0%	50 %	Ū		5070	100.0%	100%
	100.0%	30%					
Other White	100.0%				8	100.0%	100%
Other White	100.0% 73 100.0%			0.0%	8	100.0% 7. <b>5%</b>	100% 80.0%
Other White Mixed	100.0% 73 100.0%	3.0%	0.0%	0.0%	8	100.0% 7. <b>5%</b>	100% 80.0% 65.0%



county.	T ICKaway	
Metro Area:	Columbus Area	
Township:	Harrison	
ZIP Code:	43103	About, Terms, Privacy support@statisticalatlas.com
Unified School District:	Teays Valley	© Cedar Lake Ventures, Inc.
Congressional District:	OH-15	
State Senate District:	OH-20	Data from the US Census Bureau.
State House District:	OH-78	Road data © OpenStreetMap contributors.
Neighboring Villages:	South Bloomfield	Updated on Sep 4, 2018, v1.1.d365c65b1203feeabd268194a484a408c4d69da0
Nearby Cities:	Canal Winchester, Circleville, Groveport	
Nearby Unincorporated Places:	Logan Elm Village	
Nearby Villages:	Commercial Point, Darbyville, Lithopolis, Lockbo	burne, Obetz, Stoutsville